los Alamitos Unified School District



Community Outreach Meeting: Trustee - Area Based Elections

September 18, 2019

Community Outreach Meeting:

Trustee — Area Based Elections



- Welcome and Introductions
- Purpose of Community Outreach Meeting:
 - Explain CVRA and Board Elections
 - Outline process
 - Questions and Feedback
- Two Public Hearings Prior to Drafting Sample Maps:
 - 1. Sept. 24, 2019 at 6:30 PM
 - 2. Oct. 14, 2019 at 6:30 PM
- Two Public Hearings After Sample Maps are Drafted:
 - 1. Nov. 12, 2019 at 6:30 PM
 - 2. Dec. 10, 2019 at 6:30 PM

Community Outreach Meeting:

Trustee — Area Based Elections



- CVRA is a state law which prohibits at-large voting systems that impair the ability of racial or ethnic minorities to elect the candidate of their choice.
- CVRA favors district-based election systems in which candidates must reside in a trustee area and only the voters residing in that trustee area vote for those candidates.
- To avoid the potential for litigation and the cost of attorney fees, the Board has decided to modify the current election system and establish a district-based system for the 2020 election and beyond.
- The election system will not affect school attendance boundaries.

Visit our website at www.losal.org/voting

Demographer Introduction:



Dr. Justin Levitt, Vice-President, National Demographics Corporation





Los Alamitos Unified School District Introduction to Districting

Dr. Justin Levitt, Vice-President, National Demographics



Election Systems


4

1. "At Large"

2. "From District" or "Residence" Districts

3. "By District"

The California Voting Rights Act was written to specifically require by-district elections.



California Voting Rights Act (CVRA)

7

- □ Under the Federal Voting Rights Act (passed in 1965), a jurisdiction must fail 4 factual tests before it is in violation of the law.
- □ The California VRA makes it significantly easier for plaintiffs to force jurisdictions into "by-district" election systems by eliminating two of the US Supreme Court *Gingles* tests:
 - 4. Can the protected class constitute the majority of a district?
 - 2. Does the protected class vote as a bloc?
 - Do the voters who are not in the protected class vote in a bloc to defeat the preferred candidates of the protected class?
 - 4. Do the "totality of circumstances" indicate race is a factor in elections?
- □ Liability is now determined only by the presence of racially polarized voting

- Switched (or in the process of switching) as a result of CVRA:
 - At least 175 school districts, including:

 Lowell Elementary
 - Westminster Elementary
 - Placentia-Yorba Linda USD
 - Cypress Elementary
 - Magnolia Elementary
 - Fullerton Elementary
 - Fullerton JUHSD
 - Irvine USD

- Newport-Mesa USD
- Anaheim City Elementary
- Anaheim High
- Tustin USD
- Los Alamitos USD
- Huntington City Elementary
- Palmdale, Santa Clara and Santa Monica fought "on the merits." All lost.
 - Santa Monica and Santa Clara are appealing.
 - Palmdale spent about \$1.8 million, Santa Clara about \$800,000, and Santa Monica between \$5 and \$8 million, just on their defense.
 - No jurisdiction has won a case.


- Key settlements:
 - Palmdale: \$4.7 million
 - Santa Clara: \$3.16 million
 - Modesto: \$3 million
 - Highland: \$1.3 million
 - Anaheim: \$1.1 million
 - Whittier: \$1 million
 - Santa Barbara: \$600,000
 - Tulare Hospital: \$500,000
 - Madera Unified: about \$170,000
 - Hanford Joint Union Schools: \$118,000
 - Merced City: \$42,000



Districting Process

9

Step	Description				
Two Initial Hearings September 24 & October 14	Held prior to release of draft maps. Education and to solicit input on the communities in the District. Hearings must be within 30 days of each other				
Release draft maps	Maps must be posted at least 7 days prior to 3 rd hearing.				
Two Hearings on Draft Maps November 12 & December 10	Two meetings to discuss and revise the draft maps and to discuss the election sequencing. Hearings must be within 45 days of each other				
Final Hearing & Map Adoption	Map must be posted 7 days prior to adoption.				
Approval	Orange County Committee on School District Organization will conduct a hearing in the district on the adopted map				
2020	First by-district elections in trustee areas				
2021	Map adjusted using 2020 Census data				
2022	Remaining trustee areas hold first by-district elections				



Districting Rules

10

Federal Laws

- Equal Population
- □ Federal Voting Rights Act
- No Racial Gerrymandering

Traditional Redistricting Principles

- Communities of interest
- Compact
- Contiguous
- Visible (Natural & man-made)
 boundaries
- Respect voters' choices / continuity in office
- □ Planned future growth/growth since 2010





11

Demographic Summary

Each of the 5 Trustee
Areas must have
approximately 9,600
residents

Latinos make up 13% of eligible voters and Asians make up 11%

The additional socioeconomic data can be used, by those interested, to assist in identifying "communities of interest."

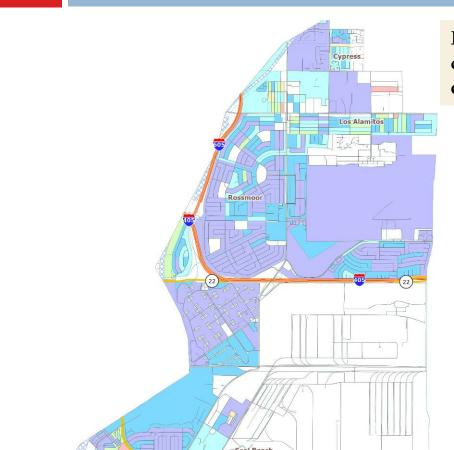
Category	Field	Count	Pct	Category	Field	Count	Pct
	Total Pop	47,947		ACS Pop. Est.	Total	49,272	
Total Pop	Hisp	6,330	13%		age0-19	9,875	20%
	NH White	34,280	71%	Age	age20-60	22,421	46%
	NH Black	780	2%		age60plus	16,977	34%
	Asian-American	5,688	12%	Immigration	immigrants	6,876	14%
Citizen Voting Age Pop	Total	38,613			naturalized	4,891	71%
	Hisp	4,880	13%	Language spoken at home	english	38,794	82%
	NH White	28,280	73%		spanish	2,825	6%
	NH Black	838	2%		asian-lang	3,502	7%
	Asian/Pac.Isl.	3,963	11%		other lang	2,046	4%
Voter Registration (Nov 2016)	Total	32,838		Language Fluency	Speaks Eng. "Less than Very Well"	3,043	6%
	Latino est.	3,390	10%	Education	hs-grad	17,283	46%
	Spanish-Surnamed	3,045	9%	(among those age	bachelor	10,810	29%
	Asian-Surnamed	2,205	7%	25+)	graduatedegree	7,126	19%
	Filipino-Surnamed	312	1%	Child in Household	child-under18	4,493	21%
	NH White est.	24,985	76%	Pct of Pop. Age 16+	employed	21,609	52%
	NH Black	618	2%		income 0-25k	3,680	17%
Voter Turnout (Nov 2016)	Total	27,822		Household	income 25-50k	3,792	18%
	Latino est.	2,787	10%	Income	income 50-75k	3,032	14%
	Spanish-Surnamed	2,503	9%	nicome	income 75-200k	7,896	37%
	Asian-Surnamed	1,727	6%		income 200k-plus	2,723	13%
	Filipino-Surnamed	256	1%		single family	13,955	62%
	NH White est.	21,394	77%	Housing Stats	multi-family	8,713	38%
	NH Black	506	2%	110dsing Stats	rented	6,080	29%
Voter Turnout (Nov 2014)	Total	17,432			owned	15,042	71%
	Latino est.	1,282	7%				
	Spanish-Surnamed	1,152	7%				
	Asian-Surnamed	934	5%				
	Filipino-Surnamed	105	1%				
	NH White est.	14,270	82%				
	NH Black est.	97	1%				
Total population data fr	om the 2010 Decennial Cen	sus.					
Surname-based Voter Re	egistration and Turnout da	ta from the Ca	ılifornia St	atewide Database.			

Latino voter registration and turnout data are Spanish-surname counts adjusted using Census Population Department undercount estimates. NH White and NH Black registration and turnout counts estimated by NDC. Citizen Voting Age Pop., Age, Immigration, and other demographics from the 2012-2016 American Community Survey and Special Tabulation 5-year data.



Latino & Asian CVAP Concentrations

10

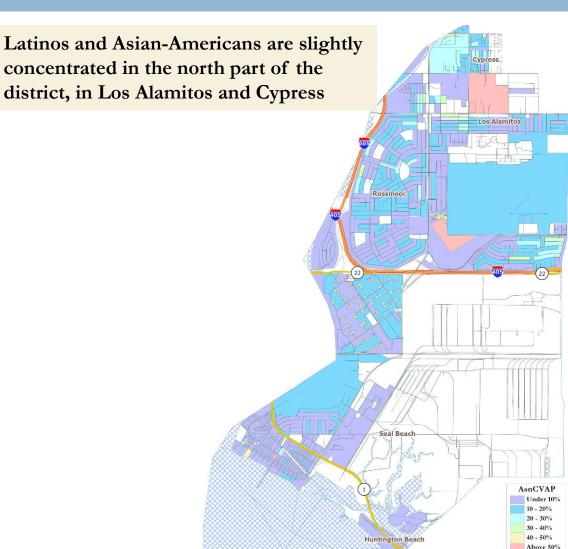


Sunset Beach

LatinoCVAP Under 10% 10 - 20%

20 - 30%

30 - 40% 40 - 50% Above 50%



African-Americans and Native Americans do not have geographic concentrations large enough to significantly swing the demographics of a trustee area.

September 18, 2019



Defining Communities of Interest

13

1st Question: what is your neighborhood or community of interest?


A Community of Interest is generally defined as a neighborhood or community of shared interests, views, problems, or characteristics.

Possible community feature/boundary definitions include:

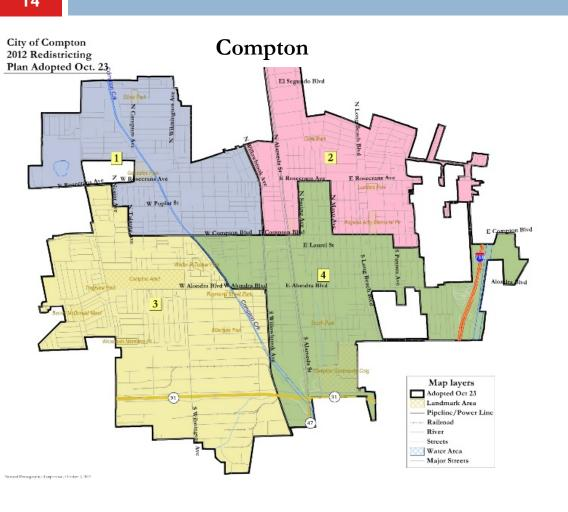
- □ School attendance areas
- □ Natural neighborhood dividing lines, such as highway or major roads, rivers, canals, and/or hills
- ☐ Areas around parks and other neighborhood landmarks
- Common issues, neighborhood activities, or legislative/election concerns
- Shared demographic characteristics
 - Such as similar levels of income, education, or linguistic isolation

2nd Question: Does a Community of Interest want to be united in one district, or to be divided to have a voice in multiple elections?






Sample Compact Maps



Glendale Unified **GUSD Facilities** Continuation / Indep. (2) Elementary (21) High (4) Middle (4) Other (12) National Demographics Corporation, July 28, 2016

Examples of highly compact maps, with nooks and jogs driven only by equal population requirements.



Sample Multiple-Representative Maps

Pasadena Colorado Blvd. South Pasadena Examples of maps where a desire **Central Unified** to have all members touch downtown (Pasadena) or rural areas (Central), or as many neighborhoods as possible (South Pasadena), led to policy-driven but

non-compact maps. September 18, 2019



Public Hearing & Discussion

16

- 1. What is your neighborhood or "community of interest"?
- 2. Do you prefer your neighborhood be kept together in one trustee area or have multiple representatives?
- 3. What are other communities of interest in the District that should be considered when drafting maps?

